

Planning Committee

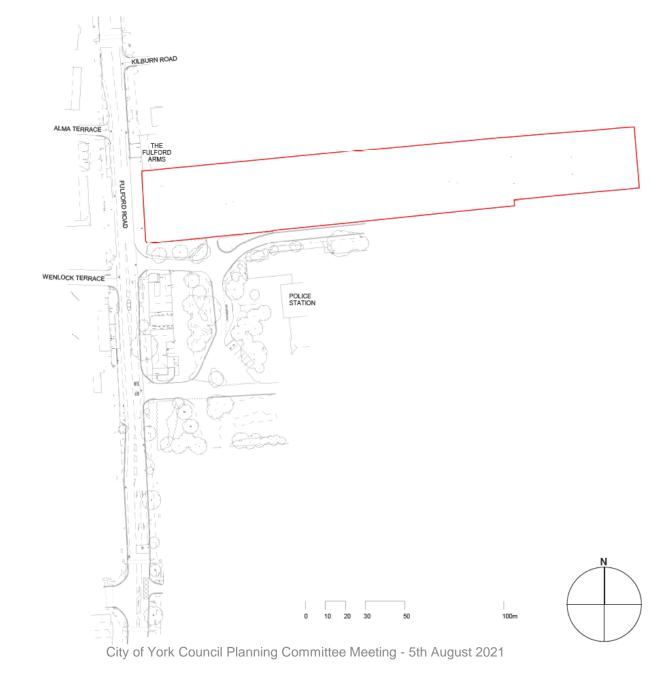
To be on Thursday 5th August 2021 at 4:30pm

21/00116/FUL - Frederick House, Fulford Road, York

Variation of condition 2 of permitted application 19/00603/FULM seeking amendments to external appearance, landscaping, internal arrangements, substation, refuse and cycle stores.



Site Location Plan







7 Constance Street Knott MII

Tel: +44 (0)161 870 1152

Copyright © 2016 Tim Groom Archifeota Limited.
All rights reserved. No part of hese drawings or
deliber to the common of the com moral rights and the right to be identified as the sulfor of the drawing or designs. The dawings or designs have been executed by the copyright owner pursuant to an exclusive licence to its client and the use of these drawings or designs is limited to its client by the terms of the lectors and all such permissions and sulhority and another than the control of the control of the licence or in the event of any act of most level proposed committed by the licensee. The copyright owner accepts and can have no liability or responsibility what soere for and in respect of any unauthorised or unitcreased use of any relatance issued upon these drawings or designs. No works of construction relying thems of the above licence or chemical without the express written consent and sutherity of the copyright cowner.

Dimensioning Flaured dimensions only to be taken from these designs and classings. Work to annotated dimensions designs and classings, Work to annotated dimensions designs and classings and the state of the classification to be informed immediately of any discrepancies better work proceeds. Drawings are to be read in conjunction with relevant specifications, shruthard engineers and designs contained in this document are confidential to the copyright camer and may not be communicated to any third party as we in accordance with a sicence for the copyright camer or with the copyright camer's written permitsion and suthertity.

Rev Description

Watkin Jones

Frederick House

Site Location Plan

Planning

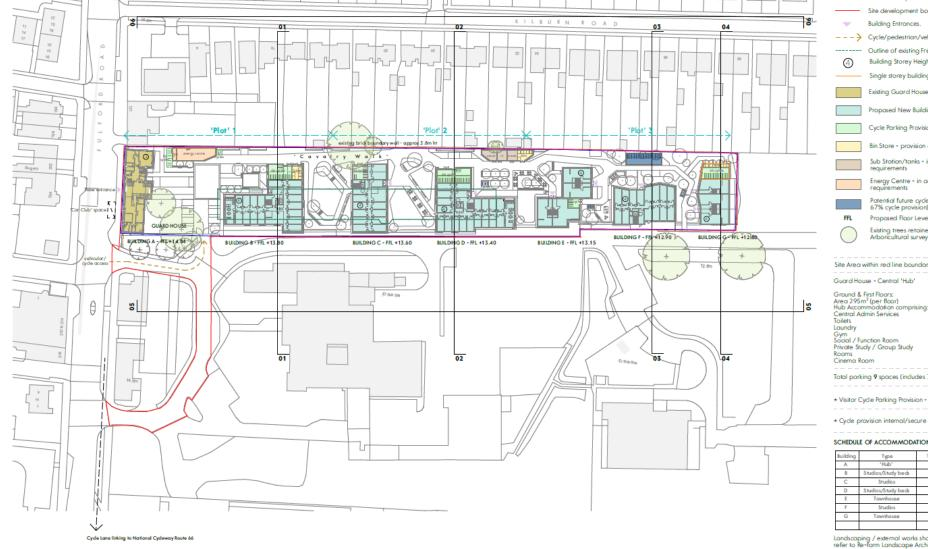
Project number Jan 2021 1077

Drawn by

CF

1:1250@A3

Previously Approved Site Layout Plan



Proposed Site Plan Scale - 1:1000@A3 Landscaping / external works shown indicatively refer to Re-form Landscape Architects drawings

Site ownership boundary. Site development boundary.

Building Entrances. — — — Cycle/pedestrian/vehicle/service route. ----- Outline of existing Frederick House.

> **Building Storey Heights** Single storey building only Existing Guard House Proposed New Buildings Cycle Parking Provision*

Proposed Floor Levels

Site Area within red line boundary 10,000m2 / 1ha

Total parking 9 spaces (includes 7 EA spaces) * Visitor Cycle Parking Provision - 18 * Cycle provision internal/secure 194 (@53)%)

SCHEDULE OF ACCOMMODATION

Studios/Study beds Studios

Guard House - Central 'Hub'

Laundry

Bin Store - provision on this plan 12 bins.

Energy Centre - in accordance with M&E requirements Potential future cycle storage (to reach 67% cycle provision)

Existing trees retained - extracted from Arboricultural survey reprt

This drawing based on OS Data Blue/Red line boundaries extracted from Met Geo EnvironmentalTopographical Survey - Drawing Ref P1700845_MET-EXT-TOP-M2-G_1



This drawing is the property of GWP Architecture. Copylight is asserved by them and the drawing is issued another condition that it is not copied, reportational, relationation displays and property of the conditional prints which yield in part, without the consets in



Inntrod	1	1 I			ı 1
---------	---	-----	--	--	-----

0 10m 20 30 40 50				Updated in line with GA Cycle provision plan Landscape Updated	CT	BP BP	Frederick House Site, York
Scale - 1:1000 @A3				Garden Room Added	FG	RT	
	09			Revised following CYC Comms Submitted for Planning		RT	Clear
City of York Council Planning Committee	07 WY 18Wd ou GWP-0	17.0	7.10	0id 0l-	JAM	RT	21 Summix FHY Development Ltd

Frederick House Site, York	Proposed Site Plan					
ummix FHY Development Ltd	Name(415)1808-GWP-)	KX-00-DR-A	(PA)-00			
	Scale 1:1000	Revision	PI2			
	Drawn/Checked JAM / RT	First Issue	25.10.1			
	Drawing Status SO - WIP					



Block B - North and **East Elevations**



1 Block B North Elevation



Block B-East Elevation







Block B Elevations 01

Planning Amendment

Drawling No. 1077-TGA-XX-XX-DR-A-0520

Block B - South and **West Elevations**




3 Block B South Elevation



4 Block B West Elevation







Watkin Jones

Block B Elevations 02

Blocks C and D -**North Elevations**




5 Block C and D North Elevation

7 Block D West Elevation

Block D - East and **West Elevations**



6 Block D East Elevation



Planning Amendment

Blocks C and D -**South Elevations**




8 Block C and D South Elevation

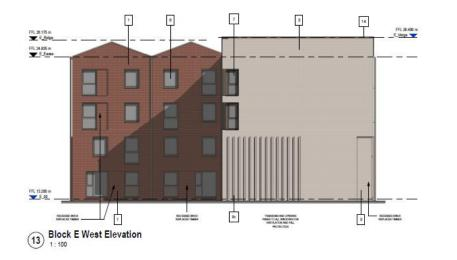
Block C - West and **East Elevations**







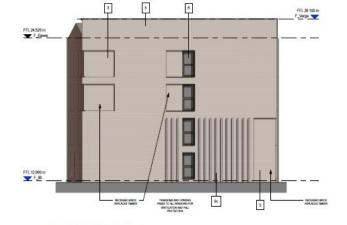
Block E – West and East Elevations





Block E East Elevation

Block F – West and East Elevations



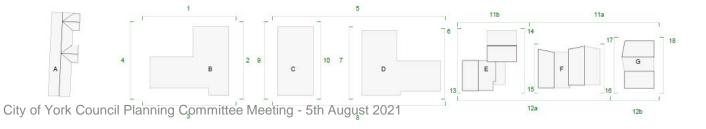


15 Block F West Elevation









Client

Project Frederick H

Block E & F Elevations

Status

Planning Amendment Project number 1077

1077 Jan : Drawn by Ch MC

1:100@A1

Blocks E, F and G -**North Elevations**



11a Block E F & G North Elevation



11b Block E F & G North Elevation (b)



Light Red Brick Cledding Buff Brick Cledding Weetherboard vertical Ember cledding (pmitted) Viewhorková verke si kohor cukádný prohlad, Auritharia Francis vod k PPC bená Auritharia Krandová place si k PPC bená Auritharia krandová place si k PPC bená Mella propis ved si popis ved PPC francis si Plad pot si ved si povis povis PPC francis si Plad pot si ved si povis hava povis poviš ved si Plad pot si ved si povis hava poviš pro divadí si place si sobi si ved hava poviš pro divadí si place si si ved si poviš hava poviš pro divadí si place si poviš ved hava poviš pro divadí si place si poviš poviš poviš pro divadí si place si poviš poviš poviš poviš poviš Viewhorková bote cinadky si h butorial pori protiadi. Okoda place si poviš manie si poviš si poviš povi



Watkin Jones

Project Frederick House

Planning Amendment

Blocks E, F and G -**South Elevations**




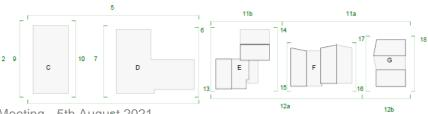
12a) Block E F & G South Elevation

Blocks E, F and G – South Elevation (b)

12b Block E F & G South Elevation





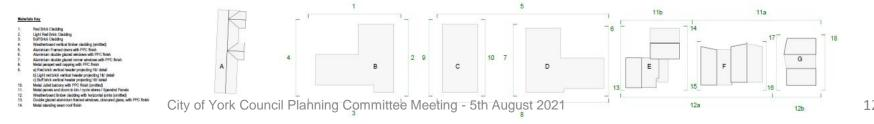


Block G – West and East Elevations











Watkin Jones

Block G Elevations

Planning Amendment


Drawing No. 1077-TGA-XX-XX-DR-A-0527

Landscape Layout





Photograph – Block B





Photograph – Block C





Photograph – Block D





Photograph – Block E





Photograph – Block F





Photograph – Block G





Photograph – View from Block F towards Guard House





Photograph – View from Guard House towards Block G






City of York Council Planning Committee Meeting - 5th August 2021

Photograph – Brickwork 1 and Brickwork 2







Photograph – View from Entrance





Photograph – View from Entrance (2)





City of York Council Planning Committee Meeting - 5th August 2021

Photograph – View from Fulford Road



